

DIGISOIL: An Integrated System of Data Collection Technologies for Mapping Soil Properties

Gilles Grandjean, Olivier Cerdan, Guy Richard, Isabelle Cousin, Philippe Lagacherie, Alain Tabbagh, Bas van Wesemael, Antoine Stevens, Sébastien Lambot, Florence Carre, et al.

▶ To cite this version:

Gilles Grandjean, Olivier Cerdan, Guy Richard, Isabelle Cousin, Philippe Lagacherie, et al.. DIGISOIL: An Integrated System of Data Collection Technologies for Mapping Soil Properties. Proximal Soil Sensing, Springer, pp.89-101, 2010, Progress in soil science, 978-90-481-8858-1 978-90-481-8859-8 978-94-007-3288-9. $10.1007/978-90-481-8859-8_7$. hal-00548807

HAL Id: hal-00548807 https://brgm.hal.science/hal-00548807

Submitted on 20 Dec 2010

HAL is a multi-disciplinary open access archive for the deposit and dissemination of scientific research documents, whether they are published or not. The documents may come from teaching and research institutions in France or abroad, or from public or private research centers.

L'archive ouverte pluridisciplinaire **HAL**, est destinée au dépôt et à la diffusion de documents scientifiques de niveau recherche, publiés ou non, émanant des établissements d'enseignement et de recherche français ou étrangers, des laboratoires publics ou privés.

Chapter 7

AO1

DIGISOIL: An Integrated System of Data Collection Technologies for Mapping Soil Properties

G. Grandjean, O. Cerdan, G. Richard, I. Cousin, P. Lagacherie, A. Tabbagh, B. Van Wesemael, A. Stevens, S. Lambot, F. Carré, R. Maftei, T. Hermann, M. Thörnelöf, L. Chiarantini, S. Moretti, A. McBratney, and E. Ben Dor

Abstract The multidisciplinary DIGISOIL consortium intends to integrate and improve in situ proximal measurement technologies for assessing soil properties and soil degradation indicators, moving from the sensing technologies themselves to their integration and application in (digital) soil mapping (DSM). The core objective of the project is to explore and exploit new capabilities of advanced geophysical technologies for answering this societal demand. To this aim, DIGISOIL addresses four issues covering technological, soil science, and economic aspects: (i) development and validation of hydrogeophysical technologies and integrated pedogeophysical inversion techniques; (ii) the relation between geophysical parameters and soil properties; (iii) the integration of derived soil properties for mapping soil functions and soil threats; and (iv) the evaluation, standardisation, and industrialisation of the proposed methodologies, including technical and economic studies.

Keywords Soil properties · Sensing technologies · Geophysical techniques · Inference model · Water content

7.1 Introduction

The main objective of the European FP7 Cooperation Work Program on Environment¹ proposes to address global environmental issues in an integrated way by advancing our knowledge and capacities to develop new technologies for sustainable management of the environment and its resources. The DIGISOIL

G. Grandjean (⋈) BRGM, Orléans, France

e-mail: g.grandjean@brgm.fr

¹Framework Program 7.

46

47

48

49

50

51

52

53

54

55

56

57

58

60

61

62

63

64 65 66

68 69

70

71

72

73

74

75

77

78 **AO4** 79

80

81

82

83 84

85

86

87

88 89

90

AO3 76

AQ2 59

G. Grandjean et al.

project started in autumn 2008. As with the iSoil project (Chapter 8), it is defined according to the FP7 work program and addresses 'technologies for data collection in (digital) soil mapping'. The multidisciplinary DIGISOIL consortium aims to integrate and improve in situ and proximal measurement technologies for the assessing soil properties and soil degradation indicators, moving from the sensing technologies themselves to their integration and application in (digital) soil mapping (DSM).

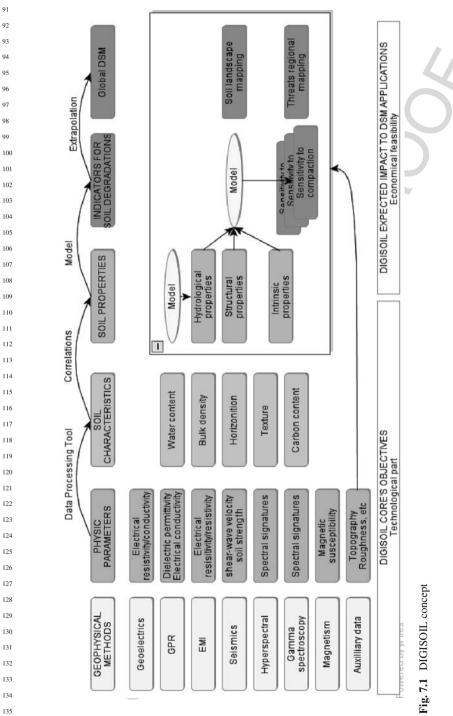
In order to assess and prevent soil degradation and to benefit from the different ecological, economic, and historical functions of the soil in a sustainable way, there is an obvious need for high-resolution, accurate maps of soil properties. The core objective of the project is to explore and exploit new capabilities of advanced geophysical technologies for answering this societal demand. To this end, DIGISOIL addresses four issues covering technological, soil science, and economic aspects (Fig. 7.1): (i) the validation of geophysical (in situ, proximal, and airborne) technologies and integrated hydrogeophysical inversion techniques (mechanistic data fusion); (ii) the relation between geophysical parameters and soil properties; (iii) the integration of derived soil properties for mapping soil functions and soil threats; and (iv) the evaluation, standardisation, and industrialisation of the proposed methodologies, including technical and economic studies.

7.2 Objectives

The purpose of the DIGISOIL project is to identify and bridge the technological gap and develop pertinent, reliable, and cost-effective geophysical mapping solutions. Considering the new equipment and signal processing developments offered by recent scientific investigations, the problem of performing soil data collections at the catchment scale using geophysical sensors can be foreseen in the near future, particularly for methods identified in the following tables (GPR, EMI, seismics, magnetics, and airborne hyperspectral) (Tables 7.1 and 7.2). Gravity-based and thermal-based methods will not be incorporated in DIGISOIL because of their low contribution to the characterisation of soil properties related to degradation processes. For gamma radiometrics, several investigations have already been carried out to study their potential for soil properties mapping (e.g. Viscarra Rossel et al., 2007). This technology has given satisfactory results and permits one to map types of clay minerals in the topsoil through the analysis of U, K, and Th anomalies in the gamma spectrum. We will not consider this method since it appears to be already used in the soil science community (Wilford and Minty, 2006). However, since the information provided by this technology has many interesting aspects, we will integrate it as potential auxiliary data in our mapping strategy. This context is therefore favourable for the development of DIGISOIL's mapping tools and products in relation to DSM applications. With respect to these issues, the milestones of the DIGISOIL project are

Proof 1 SPB-190794 Chapter ID 7 April 15, 2010 Time: 06:16pm

DIGISOIL: An Integrated System of Data Collection Technologies



G. Grandjean et al.

Table 7.1 Common elements for the identification of risk areas

Soil threats				
Soil erosion	OM decline	Compaction	Salinisation	Landslide
Soil properties				
Soil texture	Soil texture/clay content	Soil texture	Soil texture	
Soil density Soil hydraulic properties	Soil organic	Soil density Soil hydraulic properties Soil organic	Soil hydraulic properties	
	carbon	matter		
Soil-related para	ameters			
Topography Land cover	Topography Land cover	Topography Land cover		Topography Land cover
Land use	Land use	Land use	Irrigation areas	Land use
Climate Hydrological conditions Agro- ecological zone	Climate	Climate	Climate	Climate
Zone		,C	Groundwater information	Occurrence/density of existing landslides
				Bedrock Seismic risk

- 1. To develop, test, and validate the most relevant geophysical technologies for mapping soil properties: geoelectric, seismic, GPR/EMI, magnetic, and airborne hyperspectral.
- 2. To establish correlations between the measured geophysical measurements and the soil properties involved in soil functions/threats (erosion, compaction, organic matter decline, salinisation, and shallow landslides) by using innovative data processing (inversion) and correlation protocols.
- 3. To evaluate the societal impact of the developed techniques by investigating their relevance to end-user needs, their technical feasibility, and their cost-effectiveness.
- 4. To produce an exploitation plan including the standardisation of the processes and the technical specifications of the developed methodologies describing the system components in terms of equipment (sensors, acquisition system,

DIGISOIL: An Integrated System of Data Collection Technologies

Table 7.2	Potential influen	ce of soil threats	on functions	of soils
Table 7.2	r otentiai innuen	CE OF SOIL HITEARS	OH TUHCHOUS	OI SOIIS

Function of soil/soil threat	Biomass production	Storing, filtering and trans- formation	Bio diversity pools	Physical and cultural media	Raw materia	Carbon l pool	Geological and archaeo- logical heritage
Erosion	X	X	х	х	x	x	Х
Decline in organic matter	X	X	X	-	X	X	(-)
Contamination	X	X	X	X	X	X	X
Sealing	X	X	X	X	X	X	X
Compaction	X	X	X	X	_	x	X
Decline in soil biodiversity	X	X	X	-	-	Х	
Salinisation	X	X	X	_	_	X	_
Floods and landslides	Х	X	X	X	Х	X	X

x potential influence; - no influence

mobile vector), techniques (signal processing, inversion or fusion processes, specialisation), and operational protocols.

7.3 Strategy and Workplan

The DIGISOIL architecture is structured according to five items in relation to the above-cited objectives of the project:

- Identification of pertinent sensor technologies: the capabilities of the different geophysical techniques will be investigated and technically adapted so as to characterise highly complex soil properties (spatial and temporal heterogeneities, low variations of properties, context-dependant, etc.). Two series of experiments will be carried out with a two-step feedback approach in order to analyse sequentially, and on different sites, the quality of the results and the efficiency of each technology.
- 2. The data integration for estimating soil properties: the conversion of geophysical parameters into soil properties and the derivation of soil threats are not straightforward. Most of the time, several indicators are necessary to reduce the uncertainty of the estimation. Studying the different correlation between indicators and possible soil properties should finally lead to an innovative methodology of fusion, guaranteeing a final assessment in terms of soil diagnostics (soil properties, threats, and soil functions).
- 3. *Testing and validation on selected sites*: the Commission policies have to deal with various European environments. For that reason, the sensor technologies will be tested on two series of sites: (i) second-order test sites for a specific

AQ5

SPB-190794

technique adaptation and (ii) first-order sites for testing the validity domain of different sensors at the same location. The latter have been selected in order to ensure a maximal geographical representativeness within Europe. For this validation task, classical in situ invasive sensors will be used.

Proof 1

- 4. *Evaluation of the proposed methodologies*: as the intent is oriented towards serving DSM applications, the results should be evaluated in terms of technical feasibility, maturity, and economical costs.
- 5. Exploitation of the proposed methodology: with respect to the Work Program's objectives, which stipulate that technologies developed in the Collaboration Program have to be finally exploited as European services, an exploitation plan, including technical specifications of the developed methodologies, will be presented.

7.4 From Soil Threats to Geophysical Properties

The DIGISOIL project can be seen as the setting up of operational techniques useful for implementing existing and emerging EU environmental legislation and policy – like the European Soil Thematic Strategy, which aims to protect soil functions and prevent soil degradation. Table 7.3 represents the main soil and soil-related parameters to be considered by member states for delineating risk areas. Since soil texture, soil water content, soil hydraulic properties, bulk density, and soil organic matter are involved in many soil functions, these properties have to be considered the first priority. Soils under threat cannot continue to perform all their environmental, economic, social, and cultural functions in the same way after being degraded (e.g. biomass production is not possible on sealed soils). The gradual loss of performance of soil functions depends on the severity of a threat, which can be gauged in terms

Table 7.3 Main ground-based and airborne geophysical methods and related physical parameters. Italics indicate methods that will not be integrated into the DIGISOIL tool

Geophysical methods	Physical parameters			
Ground-penetrating radar (GPR)	Dielectric permittivity, electric conductivity, magnetic permeability, frequency dependence of these electromagnetic properties			
Seismic reflection and refraction	Volume and shear-wave velocities			
Electromagnetic induction (EMI)	Electrical resistivity (electric conductivity and frequency dependence)			
Electrical resistivity (geoelectric)	Electrical resistivity (almost zero-frequency)			
Gravity	Density			
Magnetics	Magnetic susceptibility and viscosity			
Airborne thermic	Surface temperature			
Airborne hyperspectral	Spectral reflectance			
Gammametry	Gamma spectrum (U, K, Th)			

7 DIGISOIL: An Integrated System of Data Collection Technologies

Table 7.4	PLS regression output statistics of the best model for each dataset	

Data	Calibration			Validation			
	N	RMSEC ^a g C kg ⁻¹	RMSEC/SD	N	RMSEP ^b g C kg ⁻¹	RPD ^c	\mathbb{R}^2
ASD	108	2.8	0.45	37	3.3	1.79	0.82
ASD^d	77	1.7	0.25	24	2.4	2.33	0.90
CASI (Ortho)	94	3.0	0.93	32	4.4	1.08	0.44
CASI (Attert)	75	3.4	0.51	24	3.8	1.97	0.87
Casi+SASI	73	2.9	0.60	26	1.9	2.50	0.92

^aRoot mean square error of calibration

279 280 281

282

283

284 285 286

287

288

289

290

291

292

293

294

295

297

298

299

300

301

302

303

304

305

306

307

308

310

311

312

313

314

315

of its intensity and duration. Depending on the type of threat, different soil functions may be affected (Table 7.4). In some cases more than one threat occur on a certain piece of land.

The combination of threats sometimes worsens their effect on soil functions. As illustrated in Fig. 7.1, which summarises the DIGISOIL concept, the core objectives of the program are focused on determining the most relevant soil properties, which in a second phase (and through the use of pedo- and hydro-models, as well as auxiliary data) will allow us to map soil threats and functions (Tables 7.3 and 7.4). In the last decades, geophysical prospecting applied to subsurface characterisation has been of an increasing interest, particularly in soil science. Major advances in this technological domain can be attributed to the development of integrated measuring systems, increasing computing power, equipment portability, and hardware/software diffusion. In this context, two kinds of technological platforms can be involved: ground-based and proximal technologies, working from the surface and from the air. Ground-based geophysical instruments are now equipped with digital signal processing and recording capabilities previously restricted to large corporate computing centres. This improved computational capacity has provided investigators with near real-time results that, in turn, drive improvements in instrument sensors and processing algorithms. In a similar way, recent airborne geophysics has sparked strong interest due to the possibilities of civil airplanes equipped with optical, thermal, or hyperspectral sensors. The most common methods that take advantage of these enhancements, and their related parameters, are listed in Table 7.5.

Measuring the electrical resistivity of soil was proposed in the DIGISOIL project because it is closely related to several soil parameters and can be performed over areas of several hectares with high resolution (Panissod et al., 1997; Chapter 26, this volume). Up to now, the interpreting electrical measurements have remained difficult because the different influences soil parameters have on electrical resistivity are still hard to discriminate. There are numerous relationships between electrical resistivity and any one soil physical or chemical parameter. For example, there are

AQ6

^bRoot mean square error of prediction

^cRatio of performance to deviation (RMSEP/SD)

^dOnly including the dataset of dry soil surfaces

linear (or more complex) correlations between electrical resistivity and soil temperature (Keller and Frischknecht, 1966), soil water content and salinity (Sen et al., 1988), soil cationic exchange capacity (Shainberg et al., 1980), soil texture (i.e. clay content), and soil porosity (Friedman, 2005). Other studies have demonstrated the influence of soil structure on electrical resistivity, such as the impact of bulk density or the effect of cracks (Samouëlian et al., 2003).

Spatial electrical investigations therefore enable us to describe soil structural heterogeneity, with the aim of delineating specific zones for use in precision agriculture or to map soil texture (Tabbagh et al., 2000) or salinity (Corwin et al., 2006). Nevertheless, despite these known relationships, it remains difficult to describe the effect of ancillary parameters on electrical resistivity, especially the effect of the soil structure (which changes quickly under the influence of water content and temperature). To address these issues, specific experiments will be conducted in the DIGISOIL project, such as taking measurements that should help describe the evolution of at least one or two parameters (assuming the others remain constant). As an example, Fig. 7.2 shows three electrical resistivity maps recorded at three dates when only the soil water content was supposed to vary (Besson et al., 2008).

Other studies will evaluate the possibility of using field spectroscopy (Chapter 11) to estimate carbon content (Stevens et al., 2006). Visible and nearinfrared (VNIR) spectral analysis and diffuse reflectance analysis are techniques that can rapidly quantify various soil characteristics simultaneously (Ben-Dor and Banin, 1995; Viscarra Rossel et al., 2006). There are three types of VNIR techniques (Chapter 13), which operate at different spatial scales and in different environments; (1) laboratory spectroscopy (LS); (2) portable field spectroscopy (PS); and (3) imaging spectroscopy (IS). LS and PS rely on ground-based sensors (such as the Fieldspec Pro FR from Analytical Spectral Devices covering 350-2,500 nm). IS uses air- or space-borne sensors such as the Compact Airborne Spectrographic Imager or CASI (covering 405-950 nm) and the Shortwave Infrared Airborne Spectrographic Imager (SASI), covering 900–2,500 nm). Two different test sites in southern Belgium were monitored within the framework of the Belgian airborne imaging spectroscopy campaigns under the PRODEX program. The aim was to explore the capabilities of VNIR spectroscopy in the context of soil organic carbon (SOC) inventories and monitoring. The sites, Ortho in the Ardennes (50°8' N, 5°36' E) and Attert (49°45' N, 5°44' E), were overflown with a CASI sensor in October 2003 when cereal fields had been ploughed, harrowed, and reseeded.

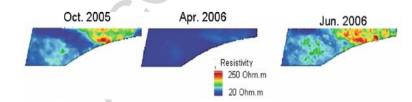


Fig. 7.2 Resistivity maps for three dates showing the impact of water saturation in soils on electrical resistivity (Besson et al., 2008)

AQ7 326

316

317

318

319

320

321

322

323

324

325

327

328

329

330

332

333

334

335

336

337

338

339

340

341

342

343

344

3/15

346

347

348

349

 $AQ8_{331}$

350 351 352

> 353 354

355 356 357

358

359

360

7 DIGISOIL: An Integrated System of Data Collection Technologies

Exactly 120 soil spectra from 13 bare fields were taken at Ortho and 40 from 10 bare fields at Attert using the Fieldspec Pro (ASD). At the same sites, topsoil (0–5 cm) samples were taken and analysed for moisture content and organic carbon content (the latter by wet oxidation). Furthermore, three bulk density samples were taken in each field in order to calculate the SOC stock in the ploughed layer (mean thickness 22 cm). Another dataset from a previous IS campaign near Attert, using both CASI and SASI sensors, was also analysed. We used both stepwise and partial least square (PLS) regression analysis to relate spectral measurements to SOC content. Root mean square error of prediction (RMSEP) for the ASD ranged from 2.4 to 3.3 g C kg^{-1} depending on soil moisture content of the surface layer (Table 7.4). Imaging spectroscopy performed poorly, mainly due to the narrow spectral range of the CASI. Tests using both the CASI and the SASI performed better. The variation in soil texture and soil moisture content degrades the spectral response to SOC contents. Currently, RMSEP allows us to detect an SOC stock change of 1.9-4.4 g C kg⁻¹ or 4.2-9.9 Mg C ha⁻¹ in the upper 22 cm of the soil and is therefore still somewhat high, at least in comparison with changes in SOC stocks resulting from management or land conversion reported in the literature (0.3–1.9 Mg C ha⁻¹ yr⁻¹; Freibauer et al., 2004). A detailed SOC map produced by IS reflected the patterns in SOC content due to the site's recent conversion from grassland to cropland (Fig. 7.3).

Accuracy of the spectral techniques is lower than that of most routine laboratory SOC analyses. However, the large number of samples that can be analysed by hyperspectral techniques outweighs the slight loss of precision compared to

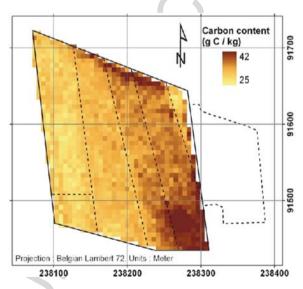


Fig. 7.3 Map of soil organic carbon content in a freshly ploughed field after land consolidation. The borders of the original fields that were joined are indicated with *dashed lines* (Stevens et al., 2006)

This 432 figure 433 will be printed 434 in b/w 435

traditional chemical analyses. The greatest potential lies in airborne applications because imaging spectroscopy can cover a wide region almost instantaneously and produce thousands of samples. Relatively poor detection levels are attributed to sensor characteristics (artefacts, noise, and limited spectral range) and factors affecting the soil spectral response (limited variability in SOC content, disturbing factors). The problem of disturbing factors will be addressed in the DIGISOIL project, through an experimental study of the effect of soil moisture, soil texture, and soil roughness on reflectance. Experiments on soil texture recovery, particularly well-suited for distinguishing between calcite and clayed minerals and using ULM's onboard sensors, have already begun (Fig. 7.4). Furthermore, specifications for airborne sensors as well as the optimal strategy for calibration and validation will be documented.

Ground-penetrating radar (GPR) is an increasingly used non-invasive and proximal electromagnetic (EM) sensing technology that can image the subsurface






Fig. 7.4 ULM facility and resulting images: one based on Spectral Angle Mapper (SAM) classification; the second based on SWIR data where absorption bands of mineral clays $(2.0–2.4~\mu\text{m})$ are present (Univ. Firenze). *Red*: calcite, green: chlorite, yellow: illite, blue: illite-smectite, cyan: smectite

451

452

453

454

455

456

457

458

459

460

461

462

463

464

465

466

467

468

469

470

471

472

473

474

475

477

478

479

480

481

482

483

484

485

486

487

488

489

490

491

492

493

494

495

7 DIGISOIL: An Integrated System of Data Collection Technologies

and identify its physical properties (Chapter 25). It is based on sending electromagnetic radiation (ultra-wideband VHF-UHF) into the soil and recording the reflected signals. In areas of agricultural and environmental engineering, GPR has been used to identify soil vertical structures, locate water tables, follow wetting front movement, identify soil hydraulic parameters, measure soil water content, assess soil salinity, monitor contaminants, and delineate soil compaction. Nevertheless, existing GPR techniques still suffer from major limitations due to simplifying assumptions on which they rely, particularly about EM wave propagation. In general, the radar system and antennas are not accounted for, ray approximation is applied to describe GPR wave propagation, and only the propagation time to reflectors is considered in signal processing algorithms. Reflection amplitude can also be used, but this is limited to the surface reflection for airborne GPR, and requires calibrations that are not practical for automated and real-time mapping. As a result, only a part of the information contained in the GPR data is usually used, and significant errors in the estimates are often introduced. To circumvent these shortcomings, Lambot et al. (2004) have recently developed a new approach: stepped-frequency continuous-wave monostatic off-ground GPR. The off-ground mode is particularly appropriate for real-time mapping of shallow subsurface properties. The radar system is based on ultra-wideband vector network analyser (VNA) technology. In contrast to classical GPR systems, the physical quantity measured by a VNA is exactly known and defined as an international standard. This permits the use of advanced full-waveform forward and inverse modelling techniques to estimate soil EM properties from the GPR signal, which intrinsically maximises information retrieval from the recorded data. In that respect, Lambot et al. (2004) developed a remarkably accurate EM model for their specific radar configuration, which included internal antenna and antenna-soil interaction propagation effects; they were able to exactly solve the three-dimensional Maxwell equations for wave propagation in multilayered media. Through GPR signal inversion, the approach has been successfully validated in a series of controlled hydrogeophysical experiments for electromagnetic soil characterisation (which included dielectric permittivity, electric conductivity, and frequency dependence of these quantities). GPR data inversion has been also integrated with hydrodynamic modelling to retrieve soil hydraulic properties from time-lapse radar data and to monitor the dynamics of continuous water content profiles (Lambot et al., 2006). In addition, the technique improves shallow subsurface imaging, which represents an important asset for determining high-resolution soil stratigraphy. Figure 7.5 shows an example of a field application where the developed method is used for real-time mapping of the soil surface dielectric permittivity and correlated water content, bridging the spatial scale gap between traditional soil sampling and remote sensing in hydrology.

To complement the above-cited techniques, DIGISOIL aims also to explore innovative geophysical methods for characterising specific soil properties. In particular, seismic methods will be tested in order to quantify the soil's mechanical modulus, a parameter closely related to soil compaction (Grandjean, 2006). Already validated in geotechnics for investigating zones tens of metres in extent, the challenge will be in adapting the methodology to small seismic devices, i.e. zones of several metres.

G. Grandjean et al.

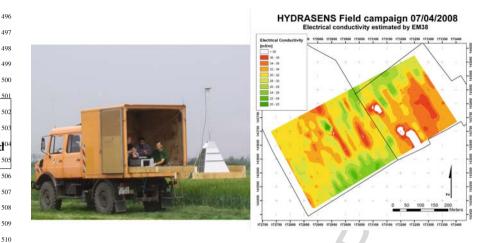


Fig. 7.5 Real-time mapping of soil surface water content with advanced GPR (Lambot et al., 2006)

7.5 Conclusions

496

497

This 502 figure will be 503

printed⁰⁴ in b/w 505

506

507

508 509

511 512 513

514 515

516

517

518

519

520

521

522

523

524

525

526

528

529 530 531

532 533

534

535

536

537

538

539

540

In order to assess and prevent soil degradation, and to benefit from the different ecological, economic, and historical functions of the soil in a sustainable way, there is an obvious need for high-resolution, accurate maps of soil properties. The core objective of the project is to explore and exploit new capabilities of advanced geophysical technologies for answering this societal demand. Some geophysical techniques that will be carried out in the project are based on positive experiences in the domain and promise to fulfil the objectives of the project. Electrical and GPR measurements, hyperspectral imagery, and more innovative methods like seismic methods will be tested and technically adapted to soil properties mapping. An important output of the project will concern the use of related soil properties in an application dedicated to digital soil mapping (Chapter 5).

Acknowledgement The DIGISOIL project is financed by the European Commission under the 7th Framework Program for Research and Technological Development, Area 'Environment', Activity 6.3 'Environmental Technologies'.

References

Ben-Dor E, Banin A (1995) Near infrared analysis (NIRA) as a rapid method to simultaneously evaluate several soil properties. Soil Sci Soc Am J 59:364-372

Besson A, Cousin I, Bourennane H, Pasquier C, Nicoullaud B, Richard G, King D (2008) Discretization of spatial and temporal soil water variability into homogeneous zones based on electrical resistivity measurements at the field scale. EUROSOIL congress 2008, Soil, Society, Environment, 25-29/08/2008, Vienna

Corwin DL, Lesch SM, Oster JD, Kaffka SR (2006) Monitoring management-induced spatiotemporal changes in soil quality through soil sampling directed by apparent electrical conductivity. Geoderma 131:369-387

544

545

555

556

559

560

561

562

569

570

577 578

585

7 DIGISOIL: An Integrated System of Data Collection Technologies

- Freibauer A, Rounsevell MDA, Smith P, Verhagen J (2004) Carbon sequestration in the agricultural soils of Europe. Geoderma 122:1–23
- Friedman SP (2005) Soil properties influencing apparent electrical conductivity: a review. Comput Electron Agric 46:45–70
 - Grandjean G (2006) A seismic multi-approach method for characterizing contaminated sites. J Appl Geophys 58:87–98
- Keller GV, Frischknecht FC (1966) Electrical methods in geophysical prospecting. Pergamon,
 Oxford
- Lambot S, Slob EC, van den Bosch I, Stockbroeckx B, Vanclooster M (2004) Modeling of groundpenetrating radar for accurate characterization of subsurface electric properties. IEEE Trans Geosci Remote Sens 42:2555–2568
- Lambot S, Slob EC, Vanclooster M, Vereecken H (2006) Closed loop GPR data inversion for soil hydraulic and electric property determination. Geophys Res Lett 33:L21405, doi:10.1029/2006GL027906
- Panissod C, Dabas M, Jolivet A, Tabbagh A (1997) A novel mobile multipole system (MUCEP) for shallow (0–3 m) geoelectrical investigation: the 'Vol-de-canards' array. Geophys Prospect 45:983–1002
 - Samouëlian A, Cousin I, Richard G, Tabbagh A, Bruand A (2003) Electrical resistivity imaging for detecting soil cracking at the centimetric scale. Soil Sci Soc Am J 67:1319–1326
- Sen PN, Goode PA, Sibbit, A (1988) Electrical conduction in clay bearing sandstones at low and high salinities. J Appl Phys 63:4832–4840
 - Shainberg I, Rhoades JD, Prather RJ (1980) Effect of ESP, cation exchange capacity and soil solution concentration on soil electrical conductivity. Soil Sci Soc Am J 44:469–473
 - Stevens A, van Wesemael B, Vandenschrieck G, Tychon B, Touré S (2006) Detection of carbon stock change in agricultural soils using spectroscopic techniques. Soil Sci Soc Am J 70:844–850
- Tabbagh A, Dabas M, Hesse A, Panissod C (2000) Soil resistivity: a non-invasive tool to map soil structure horizonation. Geoderma 97:393–404
- Viscarra Rossel RA, Walvoort D, McBratney AB, Janik L, Skjemstad J (2006) Visible, near infrared, mid infrared or combined diffuse reflectance spectroscopy for simultaneous assessment of various soil properties. Geoderma 131:59–75
- Viscarra Rossel RA, Taylor HJ, McBratney AB (2007) Multivariate calibration of hyperspectral gamma-ray energy spectra for proximal soil sensing. Eur J Soil Sci 58:343–353
 - Wilford J, Minty B (2006) The use of airborne gamma-ray imagery for mapping soils and understanding landscape processes. In: Lagacherie P, McBratney AB, Voltz M (eds) Digital soil mapping: an introductory perspective. Elsevier Science, Amsterdam, 600 pp